UPRNs and USRNs: an open standard for public sector location data. What you need to know to best support your customers

Steve Brandwood – GeoPlace Steven.Brandwood@geoplace.co.uk www.geoplace.co.uk



Our Vision and Mission

Our vision is a world where everyone benefits from the power of location data

Our mission is to excel in delivering street and addressing data that inspires innovation and transforms lives

Our strategic objectives are:

To deliver national benefit from the use of spatial addressing and streets data

To create efficiencies and improvements in the Public Sector





Common referencing is key

- Flat 1, 21 Ash Grove London NW2 3LN
- Ground Floor Flat, 21 Ash Grove London
- 21A Ash Grove London NW2
- Flat 1, 21 Ash Gr. London NW2 3LM
- 21A Ash Grove, Cricklewood
- Ground Floor Flat, Cnr Elm Grove & Ash Grove
- FL 1 21 Ashgrove





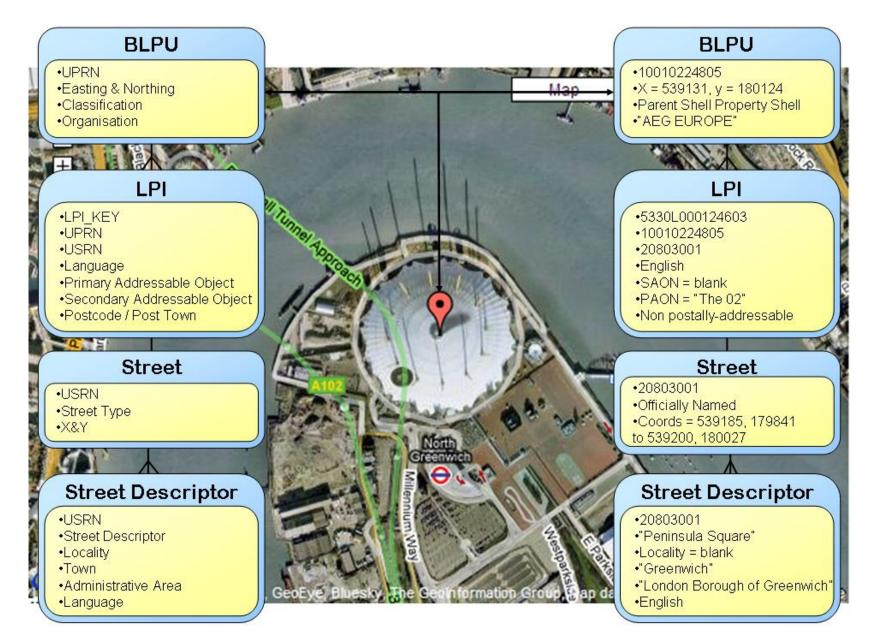
UPRN = 200004525

Parent UPRN = 200219244





Address data standards, UPRNs, X&Ys, hierarchical data model, application cross references

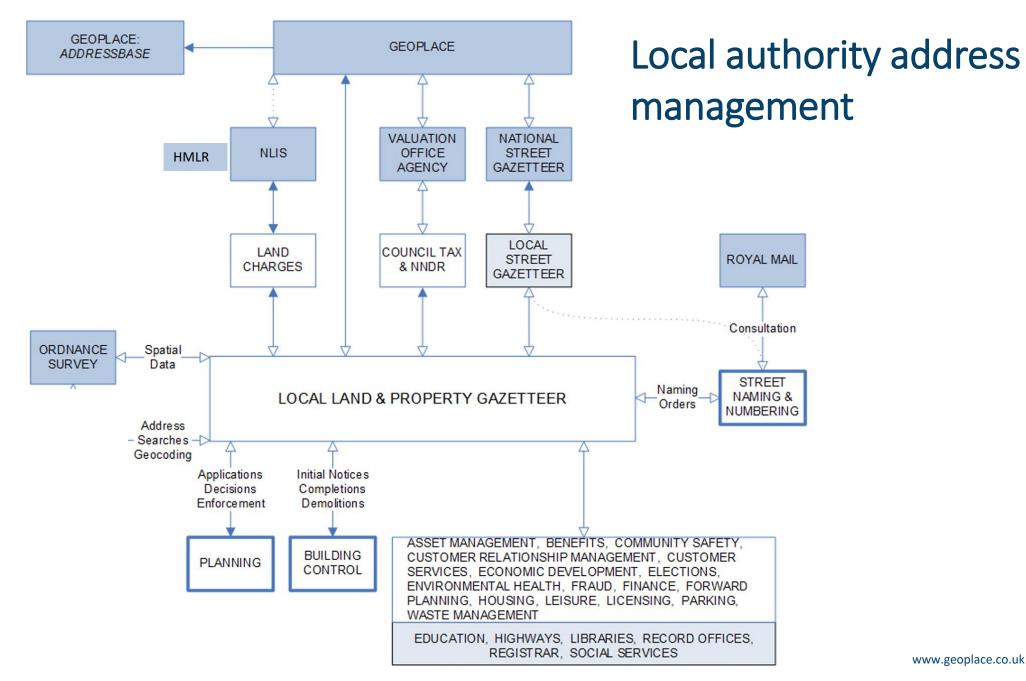




Local government role in property lifecycle management









Local authorities have been setting the example

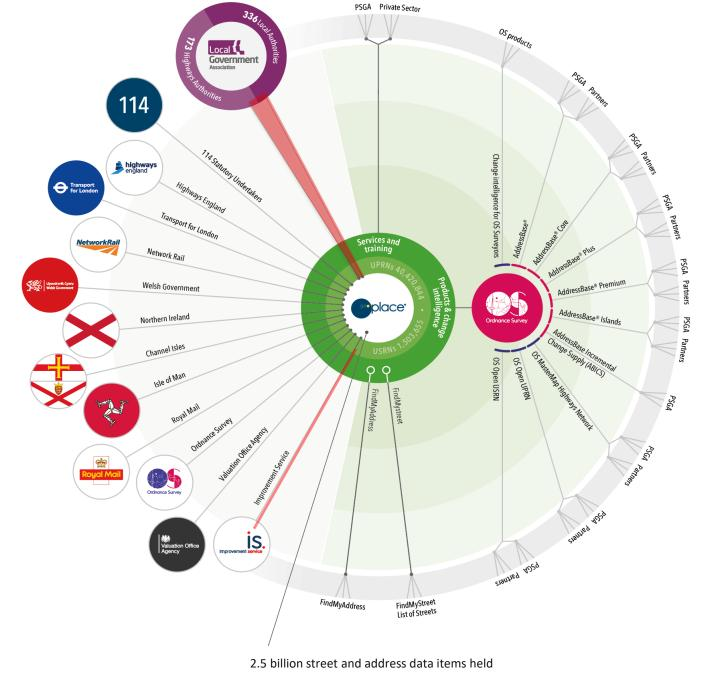




https://www.geoplace.co.uk/press/2022/report-shows-that-authorities-can-derive-61-roi-on-their-own-data



GeoPlace operations overview



2.5 million changes per month over the last year



Location ID Mandate for government

https://www.gov.uk/government/publications/open-standards-for-government/identifying-property-and-street-information



Guidance

Identifying property and street information

Updated 9 August 2022

Contents

- Summary of the standards' use for government
- 2. How these standards meet user needs
- How to use these standards



1. Summary of the standards' use for government

Use the Unique Property Reference Number (UPRN) and the Unique Street

Reference Number (USRN) standards to identify geographic locations.

Availability of Open IDs

https://www.data.gov.uk/dataset/c4f80d19-8cfa-4bf6-a283-83183842f876/osopen-uprn



OS Open UPRN

View full summary

More from this publisher All datasets from Ordnance Published by: Ordnance Survey <u>Survey</u> Last updated: 02 December 2022 Topic: Not added Related datasets OS Open USRN Licence: Other Licence View licence information OS Open Linked Identifiers OS Open TOID Summary Local Land and Property A Unique Property Reference Number (UPRN) is a unique numeric Gazetteer identifier for every addressable location in Great Britain, found in OS's AddressBase products. An addressable location may be any Search kind of building, residential or commercial, or it may be an object Q that might not have a 'postal' address – such as a bus shelter. Ordnance Survey's Open Unique Property Reference Product will



Society, business and government rely on what we all do

















Agency























NORTHUMBRIAN WATER living water











0 fwa t





















Ofcom



















NFCC National Fire











Executive







Building

Digital UK





























Growing reliance and value from our collective data for government processes and infrastructure











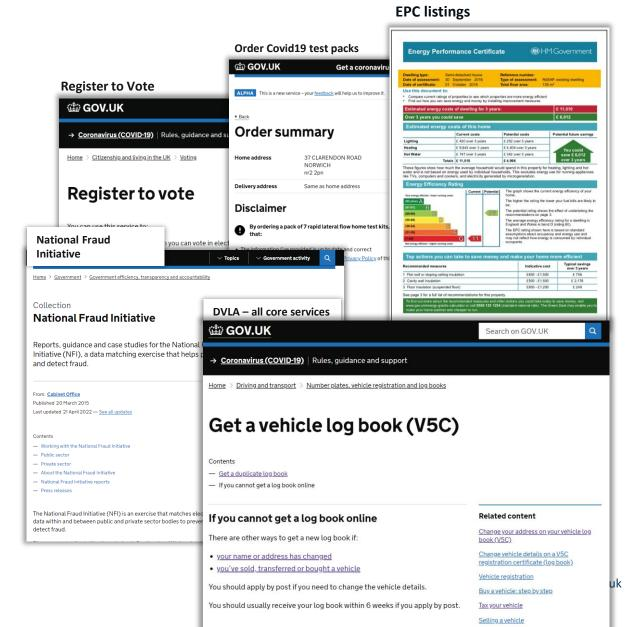












Society, business and government rely on what we do





CBRE















British Gas

















rightmove 🗅





















































Allianz (II)

























Examples of Public Sector services requirements seeding Commercial markets adoption

Theme	Public Sector	Initiative	Sectors impacted	Example AddressBase / Highways / NSG users and prospects adoption to date
Property	Department for Levelling Up, Housing & Communities Local Government Association	 Landlord Register Leasehold register Tall Buildings Register Gas Safety Energy Performance Certificate Digital Planning Planning Reform 	 Private rented sector Commercial Property agents Health & Safety Sector Property search agency transaction Property risk sector Property research and climate monitoring sector 	ZOOPLO Knight Frank
Highways & Transport	Department for Transport national highways national Association	 Street Manager Traffic Regulation Orders Trunk Road Network EV Charge point legislation Active Travel 	 Statutory Undertakers EV Charge point operators / providers Engineering Consultants Transport & Logistics Traffic & Travel 	SEUROVIA UK VolkerFitzpatrick
Digital Economy	Department for Digital, Culture, Media & Sport Department for Digital, Culture, Media & Sport Department for Digital & Data Office Central Digital & Data Office Contral Digital & Data Office Government Association	Project gigabitBroadband roll-outRegulationInteroperability	 National gigabit roll-out UK Fibre network provider market Local / rural broadband roll-out 	openreach CityFibre
Taxation and Fraud	Department for Work & Pensions Pensions Pensions Public Sector Fraud Authority Valuation Office Agency Valuation Office Companies House	 Taxation management Universal Credit Transaction Hub National Fraud Initiative Business Registration 	 Property sector Finance & accounting Credit Reference Agencies 	EQUIFAX experian.
Climate and Energy	Department for Business, Energy & Industrial Strategy Local Government of Energy & Climate Change	 NEED initiative Home Upgrade Grant Energy use Faster Switching Climate change stress tests 	 Banks / Lenders Insurers Electricity Providers Gas Providers Credit Reference Debt Collection 	RSA Nationwide Building Society LLOYDS BANK



Thank you for listening

Steve Brandwood – GeoPlace Steven.Brandwood@geoplace.co.uk www.geoplace.co.uk

